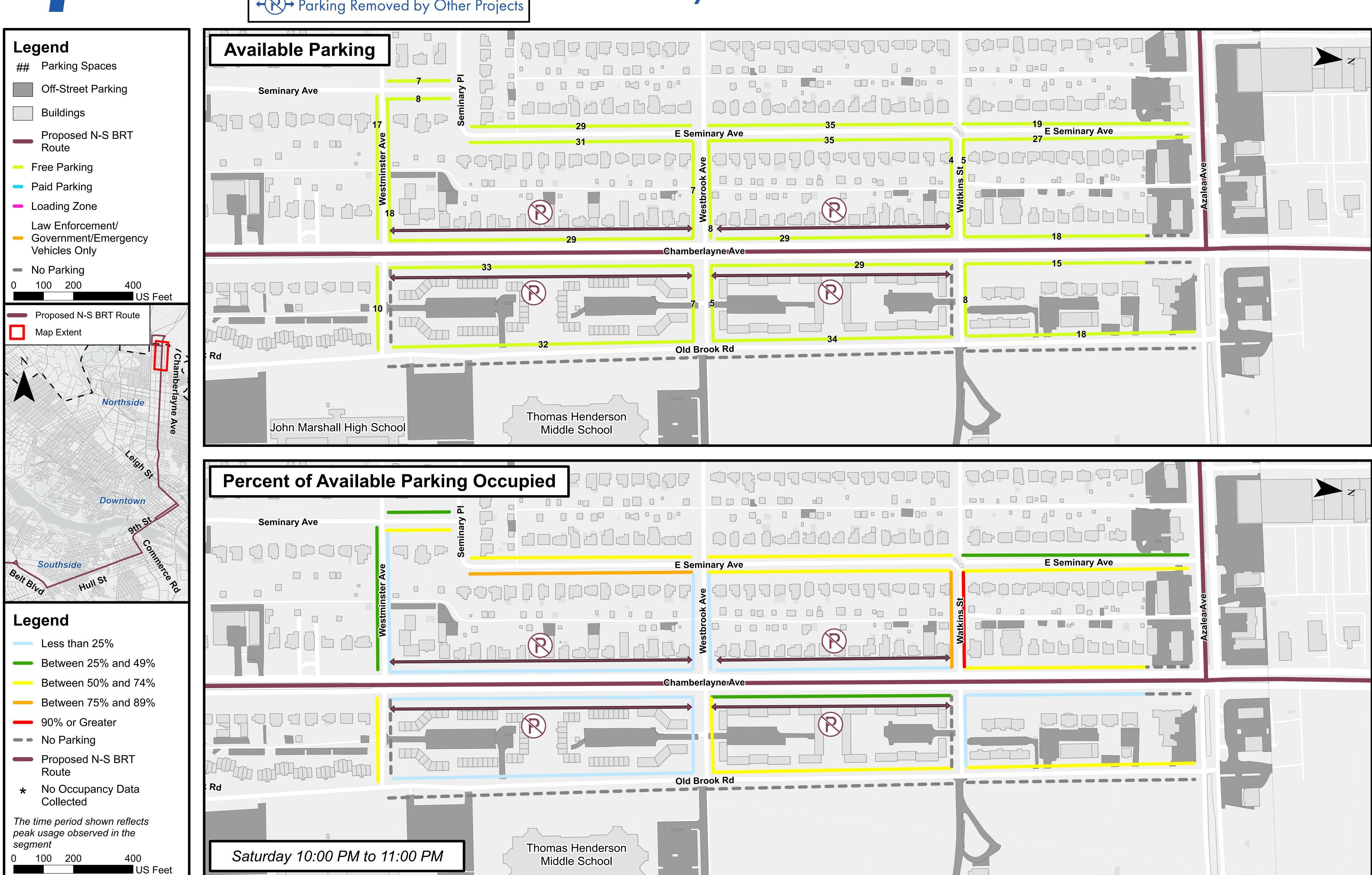




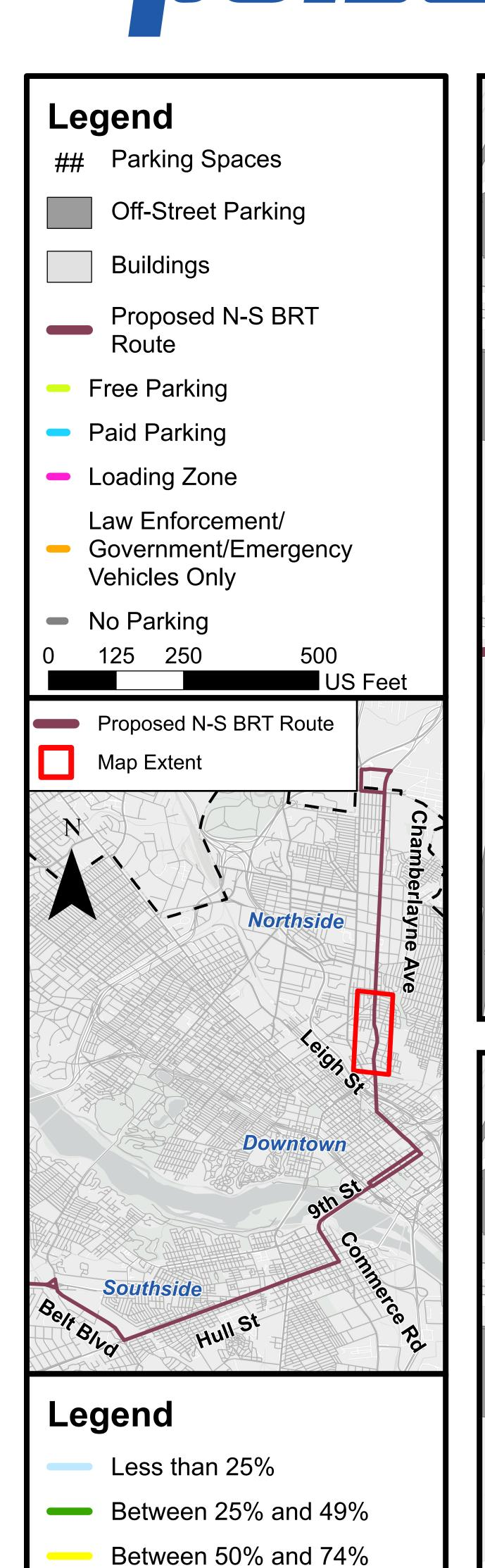
Chamberlayne Avenue from Westminster Avenue to Azalea Avenue





Parking Removed by
GRTC Pulse N-S BRT Project
Parking Removed by Other Projects

Chamberlayne Avenue from Mitchell Street to Edgehill Road



Between 75% and 89%

90% or Greater

Proposed N-S BRT

No Occupancy Data

The time period shown reflects

500

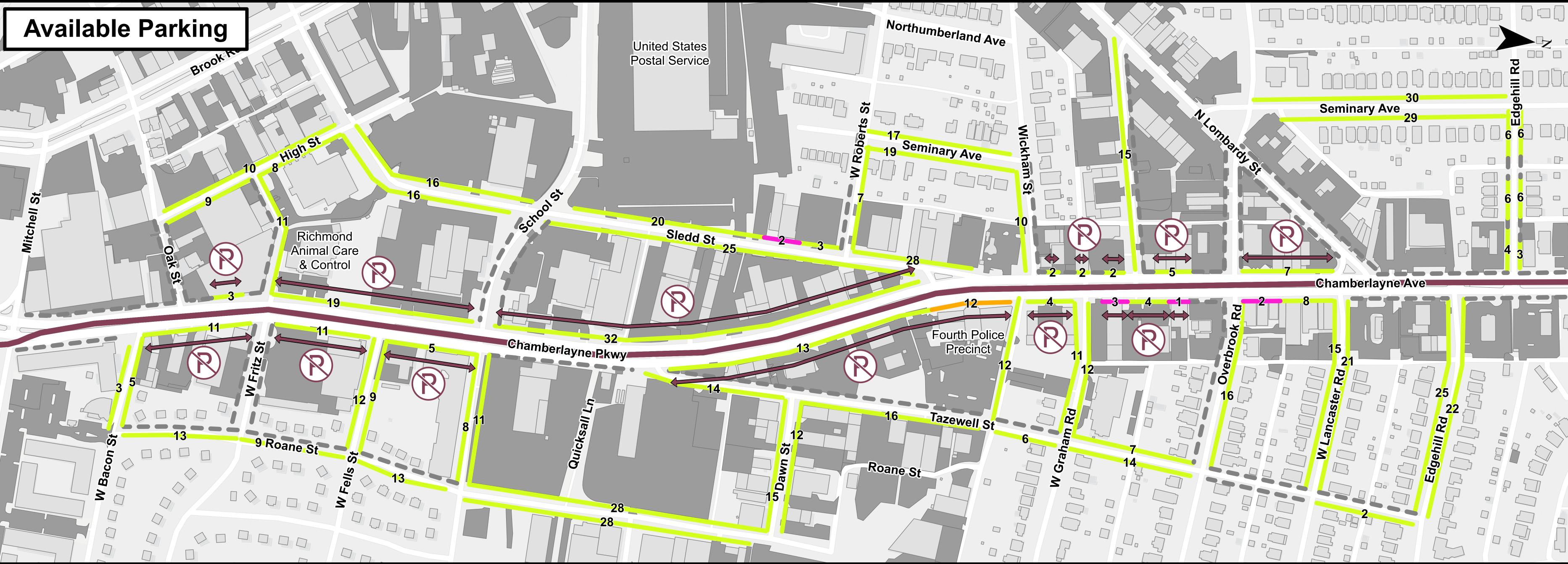
US Feet

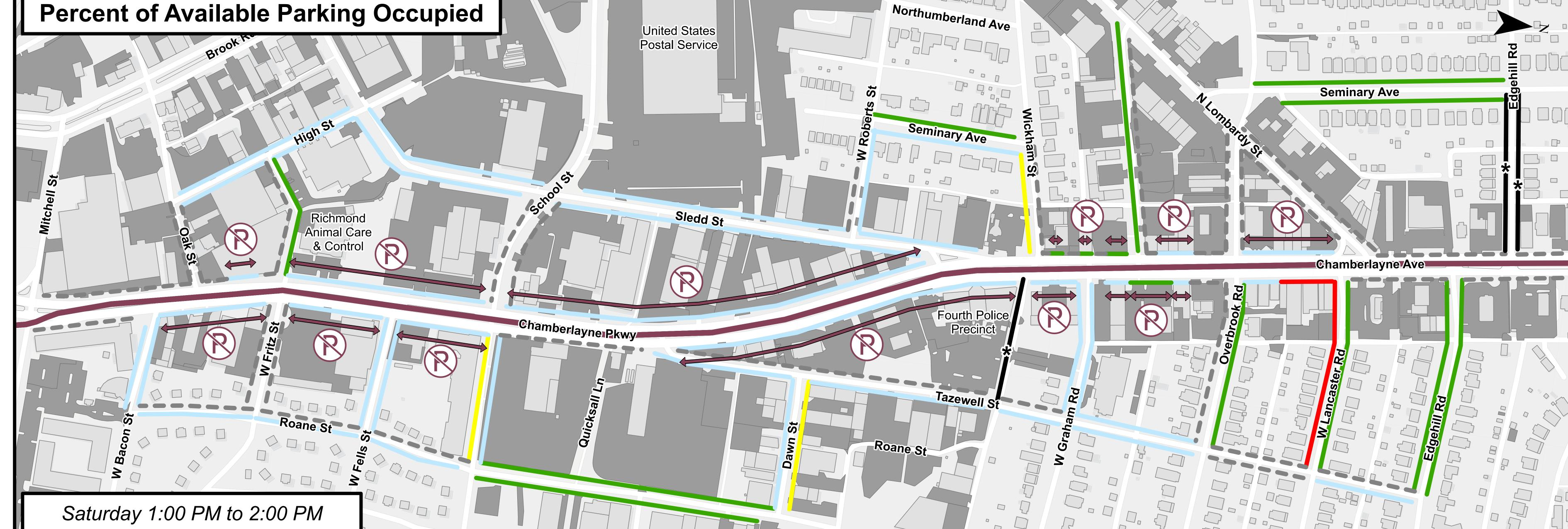
peak usage observed in the

No Parking

Route

Collected

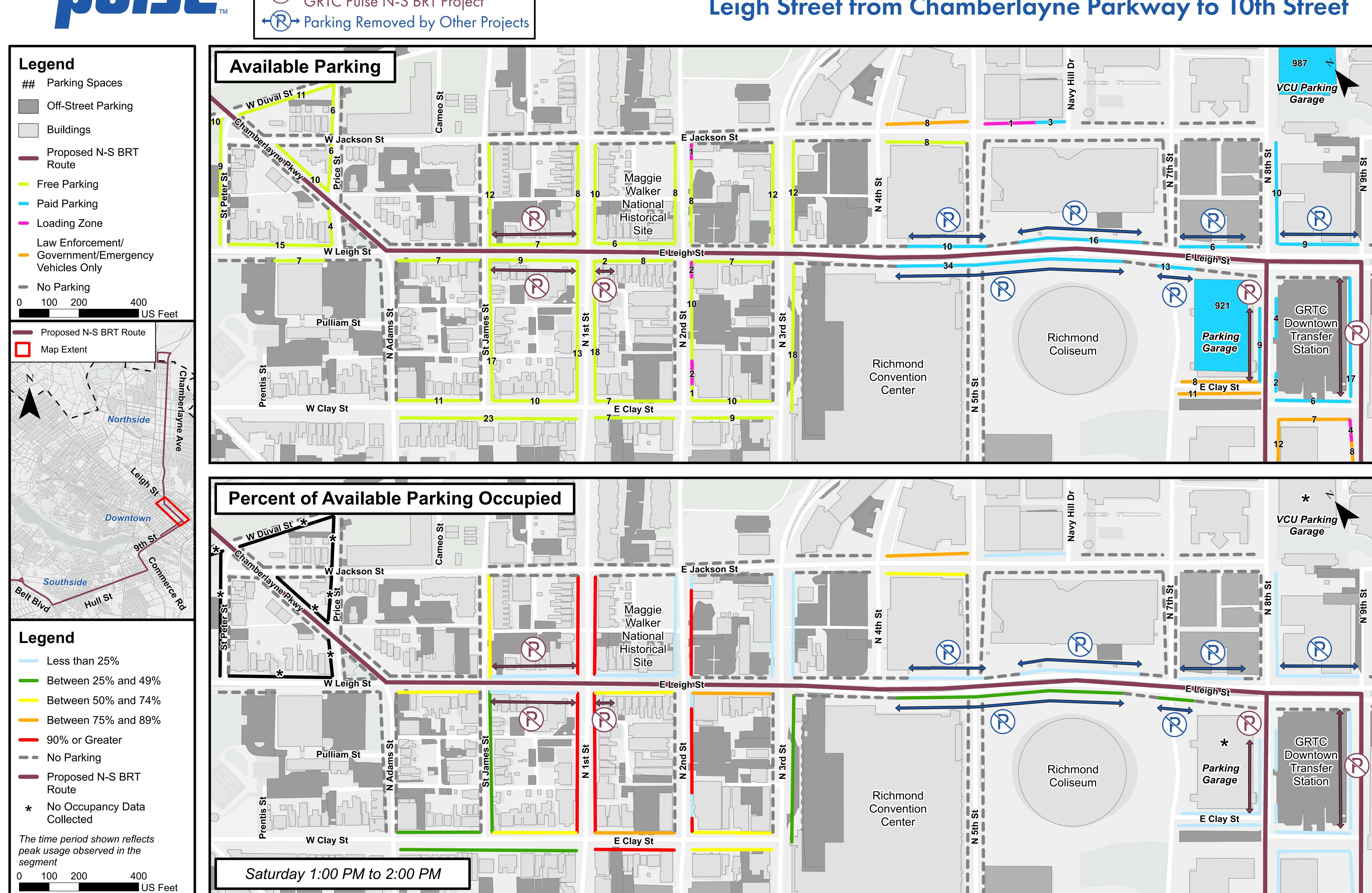






Parking Removed by
GRTC Pulse N-S BRT Project

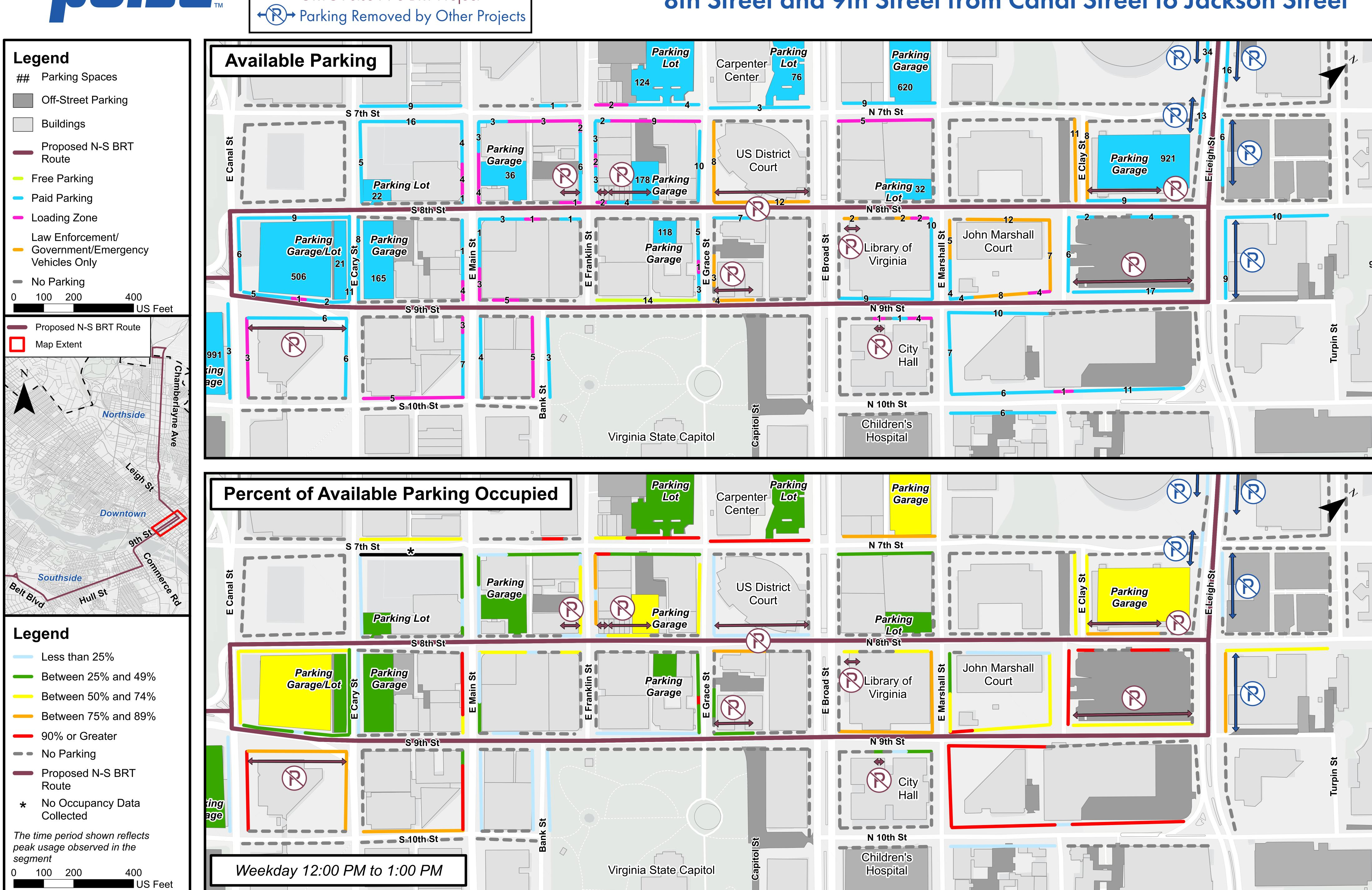
Leigh Street from Chamberlayne Parkway to 10th Street





Parking Removed by
GRTC Pulse N-S BRT Project
Parking Removed by Other Projects

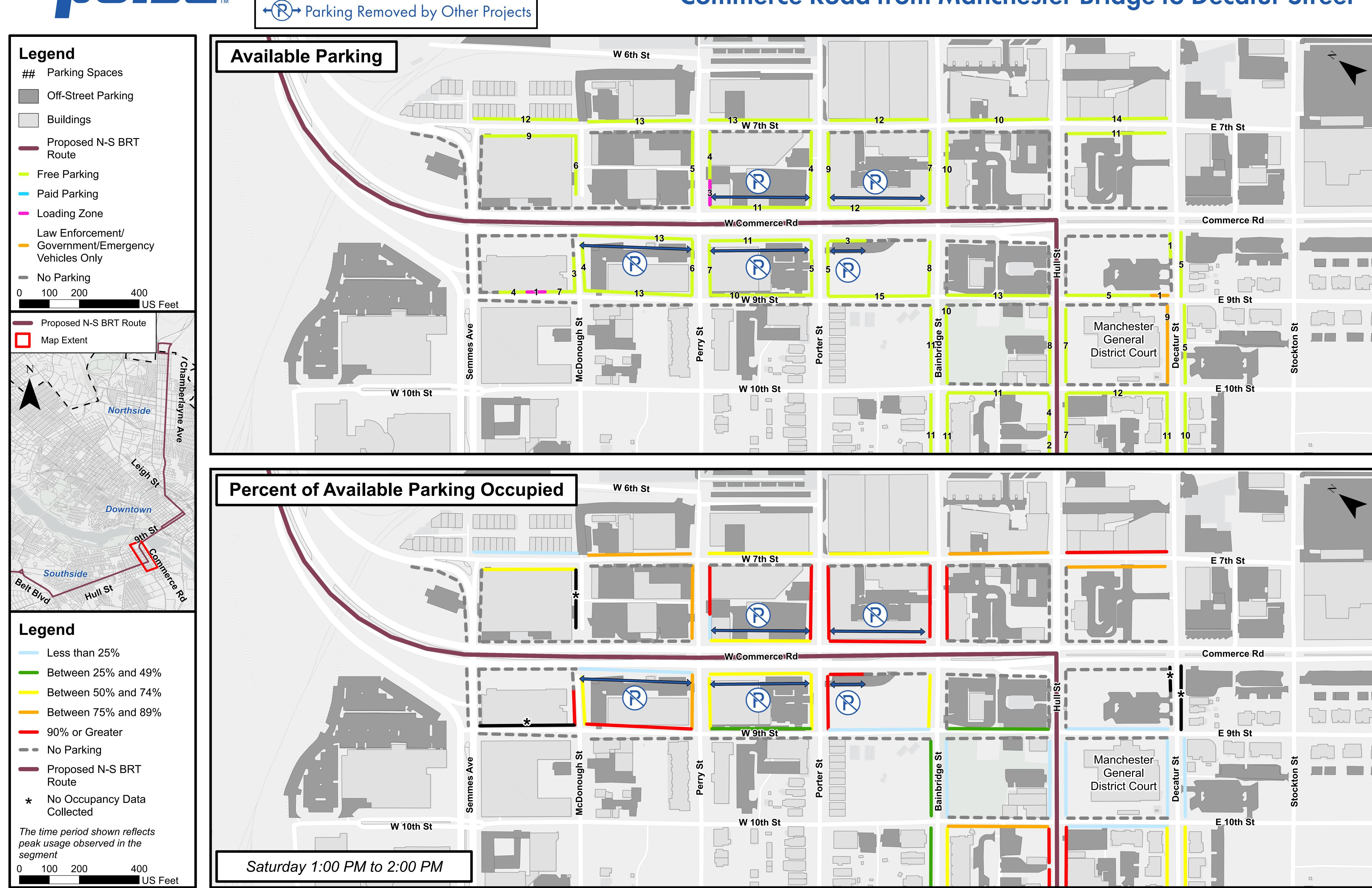
8th Street and 9th Street from Canal Street to Jackson Street





Parking Removed by
GRTC Pulse N-S BRT Project
Parking Removed by Other Projects

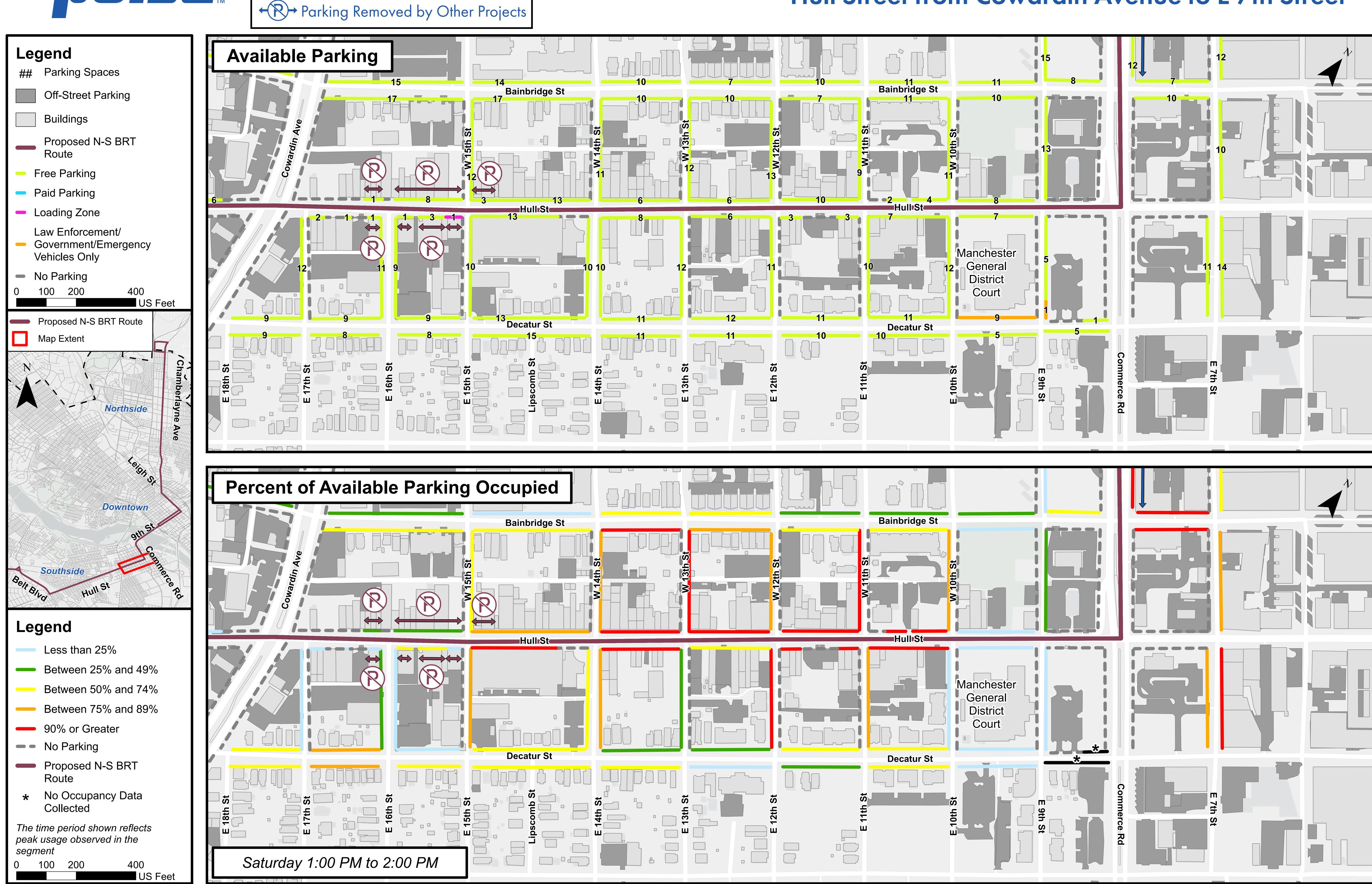
Commerce Road from Manchester Bridge to Decatur Street





Parking Removed by
GRTC Pulse N-S BRT Project
Parking Removed by Other Projects

Hull Street from Cowardin Avenue to E 7th Street





Parking Removed by
GRTC Pulse N-S BRT Project
Parking Removed by Other Projects

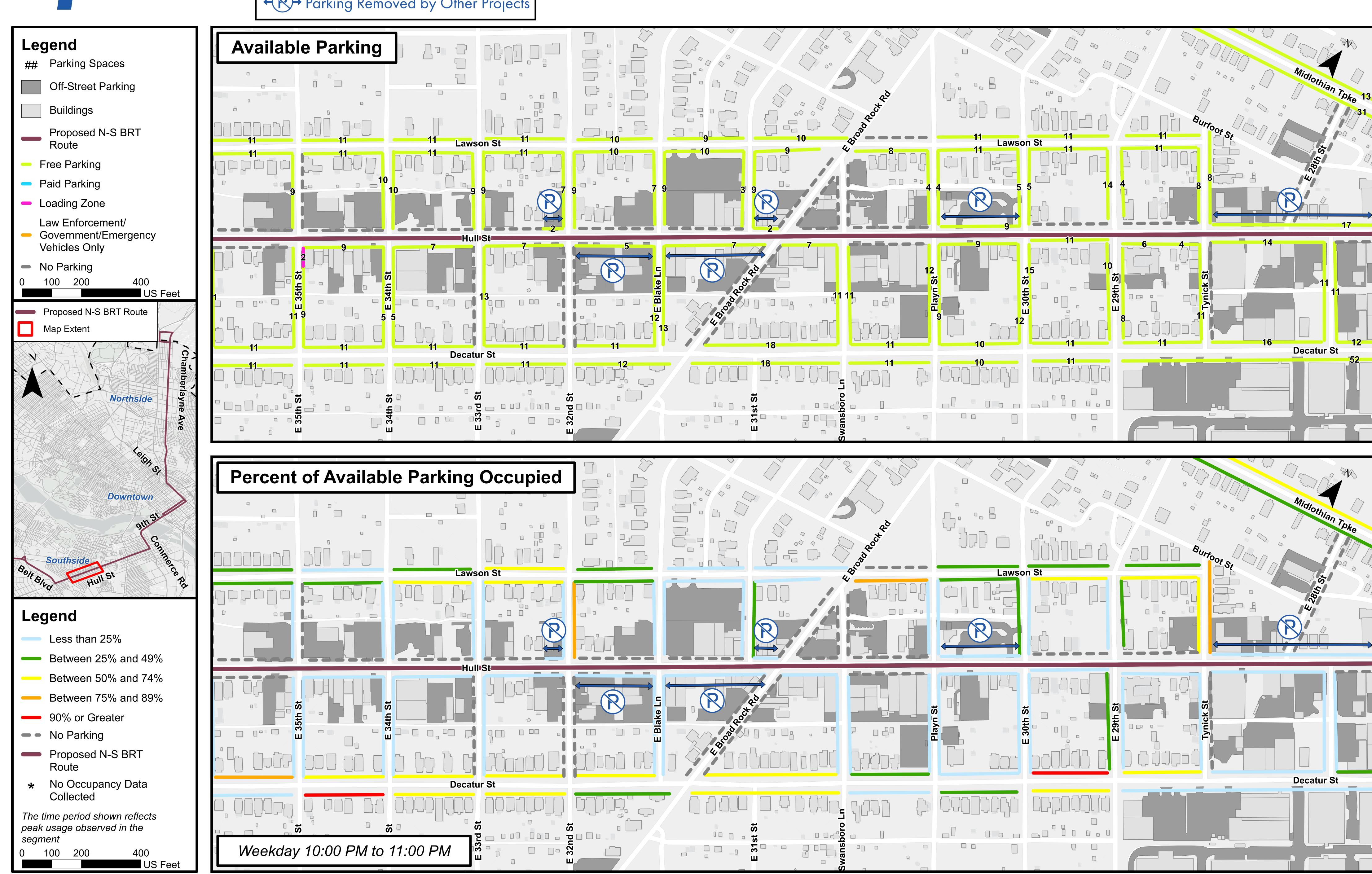
Hull Street from E 28th Street to Richmond Highway/Cowardin Avenue





Parking Removed by
GRTC Pulse N-S BRT Project
Parking Removed by Other Projects

Hull Street from E 36th Street to E 28th Street





Parking Removed by
GRTC Pulse N-S BRT Project
Parking Removed by Other Projects

Hull Street from Belt Boulevard to E 35th Street

